

In August 1682, the Welsh Quakers arrived in what is now Lower Merion and Narberth. They were seeking a home in the New World, which they had christened *The Welsh Tract*. These *Merioneth Adventurers* from the County of Merionethshire in the North of Wales, were part of William Penn's vision of the *Holy Experiment* in which the persecuted peoples of the Old World could find refuge in a land of promise and new beginnings.

Dear Fellow Residents of Lower Merion and Narberth,

There are many reasons to be proud of our community, but there is one aspect which is paramount: We together with those from the adjoining lands of William Penn's Pennsylvania, live in the part of the world which has dwelt longest in religious freedom. The fruits of this gift, along with the other personal freedoms conferred by Penn upon the inhabitants of newly-born Pennsylvania, should be prized by every generation in the face of the unfortunate recurrent evidence of human discord elsewhere in the world. Penn's lands are much more populous and Pennsylvanians are more diverse than in Penn's day. But the ideals which formed our community are as essential and dear, 325 years later, to ourselves as they were to our forebearers, whether their path to Pennsylvania came in Penn's day or just the recent past.

Bruce D. Reed, President Township of Lower Merion Board of Commissioners

Mary Jo Pauxtis, President Narberth Borough Council

Mary Jo Parefis







William Penn (1644-1718)

In 1681, William Penn, an English Quaker; namely, a member of the non-conformist religion called *The Religious Society of Friends*, received a charter from Charles II of England for *Penn Sylvania* or *Penn's Woods*. He had a vision for his new colony that he referred to as the *Holy Experiment*, a secure and peaceable haven for all people of Europe who were persecuted for their religious beliefs.



Above: This portrait of William Penn, c. 1696, was drawn in London by the English artist Francis Place around the time of Penn's marriage to his second wife, Hannah Callowhill.

Below: *Penn's Vision* is one of thirteen murals painted by Violet Oakley as part of the frieze *The Founding of the State of Liberty Spiritual* in the Governor's Reception Room of the Pennsylvania State Capitol. According to Oakley, Penn's desire was to "bring out of captivity all those who were oppressed for conscience sake, whatever their creed or belief."





William Penn, Proprietor, writes to the settlers of his colony, saying "You shall be governed by laws of your own making and live a free people." In 1682 there were twenty-three ships that brought some two-thousand colonists to settle in Pennsylvania. Over the next three years, more than ninety ships filled with Quakers and Quaker sympathizers arrived in the region.

In general, those of English ancestry settled in the immediate Philadelphia area, while the Irish settled in the Wilmington area, and the Dutch and the Germans, which included Quakers, Baptists and Moravians, settled in the Germantown area. The Townships of Merion, Haverford and Radnor became the home of the Welsh Quakers who had the dream of establishing a *Welsh Tract* as a *Barony*, or *State*, as it were, within the Province, "within which all causes, quarrels, crimes and disputes might be tried and wholly determined by officers, magistrates, and juries of our language."

In August 1684, Penn returned to England to protect his interests, to defend his Pennsylvania Charter, and to address a border dispute with Lord Baltimore who controlled the territory south of Pennsylvania. In November 1699, Penn returned to his colony, but in November 1701, Penn again had to travel back to England because of political trouble in England.



Below: One of America's most recognized folk painters, Edward Hicks, painted Peaceable Kingdom (c. 1826). A devout Quaker, Hicks admired William Penn's Holy Experiment that resulted in the establishment of religious freedom and self-government in the colony of Pennsylvania. It seemed to be a fulfillment of Isaiah's prophecy from the Old Testament: "The wolf shall also dwell with the lamb, and the leopard shall lie down with the kid; and the calf and the young lion and the fatling together; and a little child shall lead them." Hicks combined the Biblical menagerie from Isaiah with a scene of Penn purchasing Pennsylvania from the Lenape Indians. Hicks admired Penn's treaty; the only one between Europeans and Indians that was never broken. The artist saw the civil and religious liberties agreed to between the Lenape and the early English and Welsh colonists as a practical realization of the peaceable kingdom on earth.



Before his departure, on October 28, 1701, Penn signed the *Charter of Privileges for the Province of Pennsylvania and its Territories,* formally establishing a stable frame of government that, for its day, was remarkably liberal. In this document, Penn granted a set of individual rights to the inhabitants of Pennsylvania, codifying the freedom of conscience, specifying that the inhabitants were never to be "molested or prejudiced" for their religious beliefs or practices.

This document planted his *idealistic seed of a nation:* a New World form of democracy. It can be said that his *Charter of Privileges* is the root of America's free type of government. Among its provisions were: separation of church and state, representative self government, and independent religious choice. This new frame of government remained as the basic law of Pennsylvania until the American Revolution.

Unfortunately, Penn did not have an opportunity to return to Pennsylvania, and ended up functioning as an absentee Governor. He died in July 1718 and is buried in the graveyard adjacent to Jordan's Friends Meeting House in Buckinghamshire, England.



Below: This wax insignia was used to seal the *Charter of Privileges*. The design is the coat-of-arms of Admiral Sir William Penn, which is three raised cannon-balls on a bar within a shield.



The Merioneth Adventurers

Two months before William Penn's arrival, in August 1682, the first Welsh immigrants arrived from the County of Merionethshire in the North of Wales. These *Merioneth Adventurers* came to Pennsylvania on the ship *Lyon*. It came up the Schuylkill River as far as possible, at which point the passengers left the vessel and walked to Pencoyd, on the west bank of the river between present day City Avenue and Righters Ferry Road in Bala Cynwyd.

These early settlers wrote home to their friends expounding on the natural resources of their new homeland. In a letter from Dr. Edward Jones to John ap Thomas, Dr. Jones described their 5,000 acre purchase from Penn in these words. "I hope it will please thee, and the rest who are concerned, for it hath most rare timber. I have not seen the like in all these parts, there is water enough besides. The end of each lot will be on a river, as large or larger than the Dye at Bala, it is called Skool Kill River."

Again, from the early records of our ancestors they described their new homeland in the wilderness as having a *Garden of Eden quality*: "...good land as any of Adam's progeny need ask for. Its surface is undulating but not so much so as to make it undesirable for agricultural purposes... Over its surface, and through its miniature valleys, meander quite a number of streams of good soft water. So numerous are the rivulets that there is not a single farm of any magnitude

without one or more fountains of the living crystal as Rebecca went to procure when she met Isaac."

Other chronicles state: "...and the Welsh Friends were hardly forerunners even in the land, for the way had long been made clear for their peaceful entrance into their purchased lands and many were able to be seated at the very first on old 'Indian Fields'..."

IRISH SEA ANGLESEY EVANCE Westbaces LLOPS DAVIES DAMES MATTHEWS JEAKING MORSAN Lia rie nes Derpringth THOMAS FOWKES EVANS. MORGAN DOSSAN WILLIAMS HONDLE HUSHES Literatrinsed Wells OWIES OWELL LEWIS HUSSEH WILLIAMS LANGFORD POWEL MEREDITH RICHARDS RONLANDS BENNAN IBENNAN LITEMETAN HEACOCK CECHOSE DAMES NEEDS WILLIAMS ISAAC MALTERS BEVAN (BEAVAN) EYNON JEREMIAH RICHARDS LLOYD BRISTOL CHANNEL · Nevport

A typical sale of land by William Penn was in lots of 5,000 acres. Therefore, Welsh investors or patentees assigned each block of land to a *Company*. There were 7 *Companies* that comprised the *Welsh Tract* and are listed as follows:

Company Number 1: 5,000 acres

John ap Thomas of Llaithgwm of Merionethshire, and Dr. Edward Jones of Bala of Merionethshire

Company Number 2: 5,000 acres

Charles Lloyd of Dolobran of Montgomeryshire, and Margaret Davies, widow of Dolobran

Company Number 3: 2,000 acres John Bevan of Treverigg of Glamorganshire

and Margaret Davies, widow of Dolobran

Company Number 4: 5,000 acres

John ap John of Ruabon of Denbighshire, and Dr. Thomas Wynne of Caerwys of Flintshire

Company Number 5: 3,000 acres

Lewis ap David of Llandewy Velfry of Pembrokeshire

Company Number 6: 5,000 acres

Richard ap Thomas of Whitford Garne of Flintshire

Company Number 7: 5,000 acres

Richard Davies of Welshpool of Montgomeryshire

N.B. "ap" is Welsh for "son of"

Another 10,000 acres were disposed of by Penn, or his agents, in small lots to actual settlers, and another 10,000 acres were acquired a few years later by Welshmen, making the total purchase of 50,000 acres, the extent of the $Welsh\ Tract$. The patentee of each Company acted as trustee who then re-distributed the appropriate number of acres to each investor.

Map of Welsh Family Origins. These Welsh family names have been arranged according to the area in which they predominate. It has not been feasible to include all Welsh names, but the map is as complete as space permits.



The purchase of this land was made on September 16, 1681, and the members of the group were named in the personal papers of John ap Thomas as follows:

- 1,250 acres to John Thomas of Llaithgwm, yeoman
- 625 acres to Hugh Roberts of Kiltalgarth, yeoman
- 312 ½ acres to Edward Jones of Bala, chyrurgeon
- 312 ½ acres to Robert ap Davis of Gwern Evel Ismynydd, yeoman
- 312 1/2 acres to Evan Rees of Penmaen, grocer
- 312 1/2 acres to John ap Edwards of Nant Lleidiog, yeoman
- 312 ½ acres to Edward ap Owen, 'late of Doleyserre', gentleman
- \bullet 156 $\frac{1}{2}$ acres to William ap Edward of Ucheldre or Ueneldri, yeoman
- 156 1/4 acres to Edward ap Rees of Kiltalgarth, yeoman

- 156 1/4 acres to William ap John (also known as Jones) of Bettws, yeoman
- 156 1/4 acres to Thomas ap Richard (also known as Prichard) of Nant Lleidiog, yeoman
- 156 1/4 acres to Rees ap John ap William (also known as Rees Jones) of Llanglynin, yeoman
- 156 1/4 acres to Thomas Lloyd of Llangower, yeoman
- 156 1/4 acres to Cadwalader Morgan of Gwernevel, yeoman
- 156 1/4 acres to John Watkins of Gwernevel, bathilor
- 156 1/4 acres to Hugh ap John (also known as Jones) of Nant Lleidiog, yeoman
- 156 1/4 acres to Gainor Roberts of Kiltalgarth, spinster

Glossary of Terms:

bathilor [sic] bachelor - a junior member of a trade guild


chyrurgeon - a surgeon

gentleman - a man of gentle birth, attached to the household of a person of high rank

grocer - a wholesale dealer or merchant

spinster - one who practices spinning as a regular occupation

yeoman - holding a small landed estate, a freeholder of respectable standing



Lotts. Surveyed by Thomas Holme,

1687 with names of the 1681

As in many other areas of southeastern Pennsylvania, early settlers in Merion did not group their homesites; rather, Merion's farmhouses were widely scattered on large open tracts. This dispersed pattern found in much of Pennsylvania showed that settlers had little to fear from the Indians.

After getting settled on their new land, the Religious Society of Friends' first priority was to establish a place of worship. They met in private homes in the immediate area until a log cabin was built, some 200 feet east of the present Merion Friends Meetinghouse. Next, to establish homesteads, these Welsh Quakers built plantations, clearing forests and preparing the fields for farming.

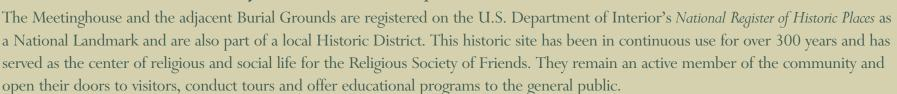
Below: The family bible belonging to John Roberts c. 1680's. Printed in Welsh, it is shown open to the *Book of Exodus*. John Roberts was from the parish of Llangian in the County of Caernarvonshire, Wales. He was a member of Richard Davies' Land Patent (Company Number 7) and arrived here in November, 1683 on the ship *Morning Star*. His 150 acres, a relatively long narrow strip of land, ran from the Schuylkill River along what became City Avenue to Conshohocken State Road. By trade, John was a Maltster who grew barley to make malt which was used to brew beer. From this original parcel of land grew *Pencoyd Farms*, the first foothold of what is today Lower Merion.

Bottom: Upon their arrival, the early settlers constructed temporary shelters. This sketch depicts a sod house located on the banks of the Schuylkill River opposite the Manayunk area.



Three Lower Merion Landmarks

The Merion Friends Meetinghouse is located at 615 Montgomery Avenue in Merion. It stands at the corner of Montgomery Avenue and Meetinghouse Lane, reminding all who pass that religious freedom and tolerance remain at the foundation of our Commonwealth. It was located beside a well traveled Indian path that the colonists also used to link the Welsh farms to Philadelphia. Construction of the Meetinghouse began in 1695 and was completed by 1714. Considering the primitive environment of the colony and the limited availability of skilled craftsmen, the Meetinghouse's sturdy stone construction and refined architectural elements surely must have set it apart.





Charter of Privileges for the Province of Pennsylvania and its Territories, 1701, Article I declares our religious fredom.

"Because no Deople can be truly happy, though under the greatest Enjoyment of Eivil Liberties, if abridged of the Freedom of their Consciences, as to their Religious Drofession and Worship.... I do hereby grant and declare That no Derson or Dersons, inhabiting in this Drovince or Territories, who shall confess and acknowledge One almighty God, the Creator, Upholder and Ruler of the World; and profess him or themselves obliged to live quietly under the Civil Government, shall be in any Case molested or prejudiced, in his or their Derson or Estate, because of his or their conscientious Dersuasion or Dractice, nor be compelled to frequent or maintain any religious Worship, Dlace or Ministry, contrary to his or their Mind, or to do or super any other Act or Thing, contrary to their religious Dersuasion."



Above: View showing the Burial Grounds. Since 1684, this site has been the final resting place of Quakers, and for all people who were in need, including Native Americans. Friends have traditionally expressed their commitment to simplicity and the equality of all persons by discouraging the use of elaborate grave markers. Graves are usually marked with plain stones bearing only the name and the birth and death dates of the deceased. The site is still an active burial ground and a beautiful and historic place of respite.

Below: Interior view showing the Principle Meeting Room. Based on a culture and architecture of simplicity, Quakers meet in silent expectancy of shared stillness. If someone feels compelled to speak, the silence will be broken. From the tiered facing benches, two of the members will shake hands, signaling the end of worship. In the loft above, school was held for boys and girls including Lenape children. William Penn attended meeting at Merion as did many other noted men from the colony. The interior reflects few changes since the last major renovation in 1829.



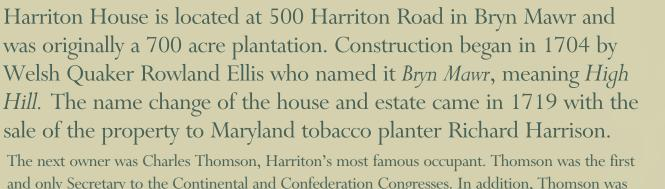
The General Wayne Inn, originally named the *The William Penn Inn*, is another landmark building. Nestled next to the Merion Friends Meetinghouse, it is located at 625 Montgomery Avenue in Merion. For more than 300 years, it has served as a gathering spot for the community, a passenger stop for

travelers on stage coaches and later, on the Philadelphia and Columbia Railway. It served Lower Merion as the place where the township supervisors held their business meetings, where in 1834, community leaders met and established our public school system, and the community came to vote.

It also was a hotel and Post Office.

It has a double distinction of being listed on the U.S. Department of Interior's *National Register of Historic Places* and is part of a local Historic District. In 2006, the Inn went through a remarkable transition from a public restaurant to the new home of *Chabad Lubavitch of the Main Line*, an innovative and creative resource for the entire Jewish community. This 300 year old structure of American tradition is another example of the *Holy Experiment*, by housing a dynamic expression of the 3300 year old Jewish tradition.





The next owner was Charles Thomson, Harriton's most famous occupant. Thomson was the first and only Secretary to the Continental and Confederation Congresses. In addition, Thomson was the designer of the Great Seal of the United States as well as the man who attested to the Declaration of Independence as an official resolution of Congress. Also, during his retirement, he provided the first translation of the Bible from Greek to English to be published on the North American continent.

Harriton House is registered on the U.S. Department of Interior's *National Register of Historic Places*. Today it is administered by the Harriton Association and is open to the public to visit and to learn about our local and national heritage.



Select Bibliography

Browning, Charles Henry. Welsh Settlement of Pennsylvania. Philadelphia, PA: W. J. Campbell, 1912.

Doebley, Carl E. Lower Merion - A Portrait from the Welsh Tract to the Present. The Lower Merion Historical Society. Philadelphia: The Philadelphia Letter Shop, Inc., 1976.

Glenn, Thomas Allen. Merion in the Welsh Tract With Sketches of the Townships of Haverford and Radnor. Historical and Genealogical Collections Concerning the Welsh Barony in the Province of Pennsylvania, Settled by the Cymric Quakers in 1682. Norristown: 1896. (Reprint: Baltimore, MD: Genealogical Publishing Company, 1970).

Glenn, Thomas Allen. Welsh Founders of Pennsylvania. Oxford, England: 1911-1912. (Reprint: Baltimore, MD: Genealogical Publishing Company, 1970).

Loth, David Goldsmith. Pencoyd and the Roberts Family. New York: 1961.

Lower Merion Historical Society. The First 300: The Amazing and Rich History of Lower Merion. Ardmore, PA: The Lower Merion Historical Society, 2000.

Maier, Phyllis C. and Mary Mendenhall Wood. Lower Merion -A History. Ardmore, PA: The Lower Merion Historical Society, 1988.

Myers, Albert Cook (editor). William Penn's Own Account of the Lenni Lenape or Delaware Indians (Tercentenary Edition). Wilmington, DE: The Middle Atlantic Press, 1970.

Pakradooni, D. Loyd and Timothy M. Michel. Glimpses: A Pictorial History of the Greater Main Line. International Printing Co., 1975.

Trussell, Jr., John B. B. William Penn: Architect of a Nation. Harrisburg, PA: The Pennsylvania Historical and Museum Commission, 1983.



Acknowledgments

Gerald A. Francis Author Denise H. Francis Reseacher Bruce C. Gill Researcher Alice Hoffman Researcher Ross L. Mitchell Researcher Joann Leonard Proofreader Michael Leonard Proofreader

Eileen R. Trainer Township Secretary Brenda J. Viola Township Public Information Officer

AcquireVisual.com Graphic Design Frantz Lithographics Services Printing

The members of the 325th Committee are grateful for the generous support that made this publication possible.

Sponsors

Gold

Township of Lower Merion

State Senator Constance H. Williams Sovereign Bank

Bronze Firstrust Bank

Additional Donors

The Kelso Company

Borough of Narberth Buddy Bear, Jeweler, Inc. Dr. Ernest and Commissioner Jane Dellheim Lower Merion FOP Lodge 28 Lower Merion Historical Society Main Line YMCA Mapes Stores North Ardmore Civic Association Riverbend Environmental Education Center St. Luke United Methodist Church State Representative Daylin Leach

State Representative Kathy M. Manderino

Township of Lower Merion Board of Commissioners

Bruce D. Reed, President (Ward 13 - Cynwyd and Merion Park) Maryam W. Phillips, Vice-President (Ward 4 - Ardmore and Haverford)

Jenny Brown, Esq. (Ward 2 - Gladwyne and Penn Valley)

Rocco J. Burdo (Ward 3 - Belmont Hills, Penn Valley and Bala Cynwyd)

Jane Dellheim (Ward 8 - South Wynnewood and East Ardmore)

Cheryl B. Gelber, Esq. (Ward 5 - North Ardmore and Wynnewood)

Brian A. Gordon, Esq. (Ward 12 - Merion)

Lewis F. Gould, Jr., Esq. (Ward 11 - Bryn Mawr, Gladwyne and Rosemont)

George T. Manos, (Ward 9 - Bala Cynwyd)

Elizabeth S. Rogan (Ward 7 - Wynnewood)

Lance Rogers, Esq. (Ward 14 - Penn Wynne and Wynnewood)

Philip S. Rosenzweig, Esq. (Ward 6 - Rosemont and Villanova)

Mark E. Taylor (Ward 1 - Gladwyne, Merion Park and Penn Valley)

V. Scott Zelov (Ward 10 - Bryn Mawr and Haverford)

Narberth Borough Council

Mary Jo Pauxtis, President Nancy V. Lotz, Vice-President

Heidi Boise

Andrew Haakenson

Matthew Pettigrew

Michael (Sam) Quinn

Robert Wegbreit

Tom Grady, Narberth Borough Mayor

Copyright® 2007 The Lower Merion Historical Society

The Lower Merion Academy 506 Bryn Mawr Avenue P.O. Box 2602 Bala Cynwyd, PA 19004

All rights reserved. No part of this booklet may be used or reproduced in any manner whatsoever without written permission

Published by:

Township of Lower Merion 75 East Lancaster Avenue Ardmore, PA 19003

Narberth Borough

100 Conway Avenue Narberth, PA 19072



William Penn holding the Charter of Privileges. The artist is unknown. John Penn, William Penn's grandson discovered this statue in a London antique shop and donated it to the Pennsylvania Hospital in 1804. It's located on the front lawn of the Pine Building at 8th and Spruce Streets.

Art Greatts

Francis Place, *Portrait of William Penn* The Historical Society of Pennsylvania.




events that shadecided to pul from William illustrations draw history that change we live in a sport of the Red D recognized

A Note from the Editorial Staff Since this community is blessed with an amazing and rich heritage, we wanted to share with you those events that shaped the foundation of this area of Pennsylvania and our new nation as we celebrate our 325th anniversary. To accomplish this task, we decided to publish this booklet that employed a dual editorial perspective of the events. As you read through the text, we tell the story by many quotes from William Penn and from our own Welsh Quaker immigrants. Parallel to the story, their words and thoughts have been brought to life by presenting illustrations drawn by some of our local and regional artists that are displayed in many of our public buildings. The result is this beautiful and colorful visual history that chronicles the early settlers to Lower Merion and Narberth. We hope that you enjoyed our tribute and that we have re-affirmed the fact that we live in a special place not only then but also now.


The *Red Dragon* has been recognized as the emblem of Wales for well over a thousand years.



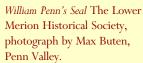
Etching of the *Merion Meetinghouse*, c. 1830, The Lower Merion Historical Society



Wampum Belt The Historical Society of Pennsylvania Collection, Atwater Kent Museum of Philadelphia.



Henry Chapman Mercer, *Penn's Treaty* Brian Hunt & Pennsylvania Capitol Preservation Committee.





Welsh Bible
The Lower Merion
Historical Society,
Photograph by
Jesse Spacco, Philadelphia.



Edward Hicks, *Peaceable Kingdom* Philadelphia Museum of Art: Bequest of Charles C. Willis, 1956.



William Penn Statue on Philadelphia City Hall photograph by Joseph S. Gracie, Bala Cynwyd.

Merion Meeting's Burial Grounds photographs by John Maki,

Penn Valley.




Map of Wales The Lower Merion Historical Society, scanned by Andrew Amsterdam, Merion Park.




Sod House sketch by John B. Satterthwaite, Narberth.





Holmes Map Showing the Boundaries of the Welsh Tract The Lower Merion Historical Society, scanned by Andrew Amsterdam, Merion Park.






Photograph of General Wayne Inn, c. 1904 Drew Johnson, Narberth.



William Penn's Signature Merion Meeting's Religious Society of Friends.



Merion Meeting's Principle Meeting Room



Violet Oakley, Penn's Vision Brian Hunt & Pennsylvania Capitol Preservation Committee.

